

Infrastructure Services 2011 - 2015 Capital Budget

Presented by: Greg Clausen

Robert Falcioni

Nick Benkovich









- 1) Introduction
- 2) Sustainability Plans
- 3) ISD Overview 2011 2016
- 4) W/WW Overview 2011
- 5) Roads Overview 2011
- 6) 2011 Highlighted Capital Roads Projects
- 7) 2011 Highlighted Capital Water Projects
- 8) 2011 Highlighted Capital Waste Water Projects
- 9) Detailed Discussion Roads Capital Budget
- 10) Detailed Discussion W/WW Capital Budget









Step 1 – Inventory

Step 2 - Value

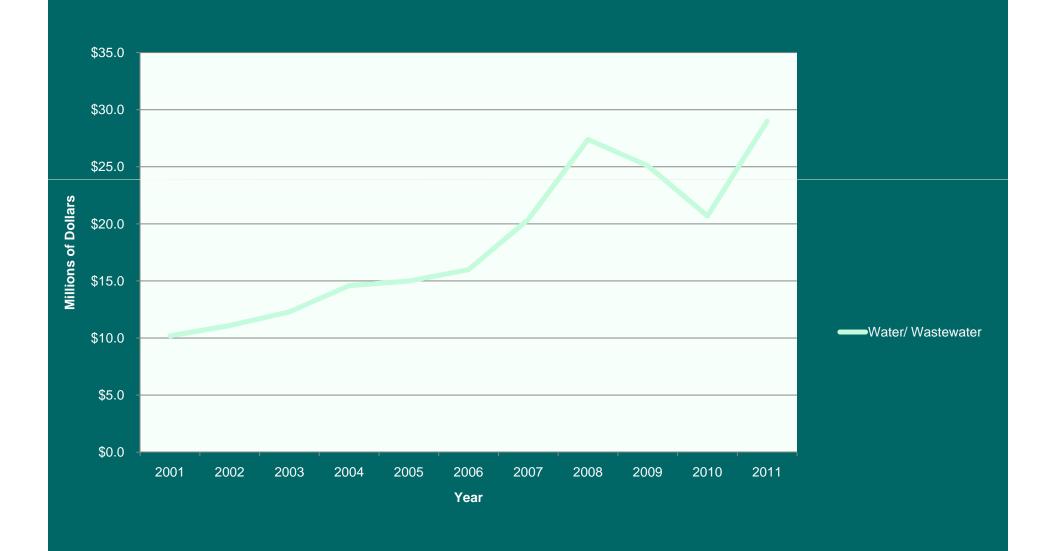
Step 3 – Life Expectancy

Step 4 – Develop Sustainability Plan

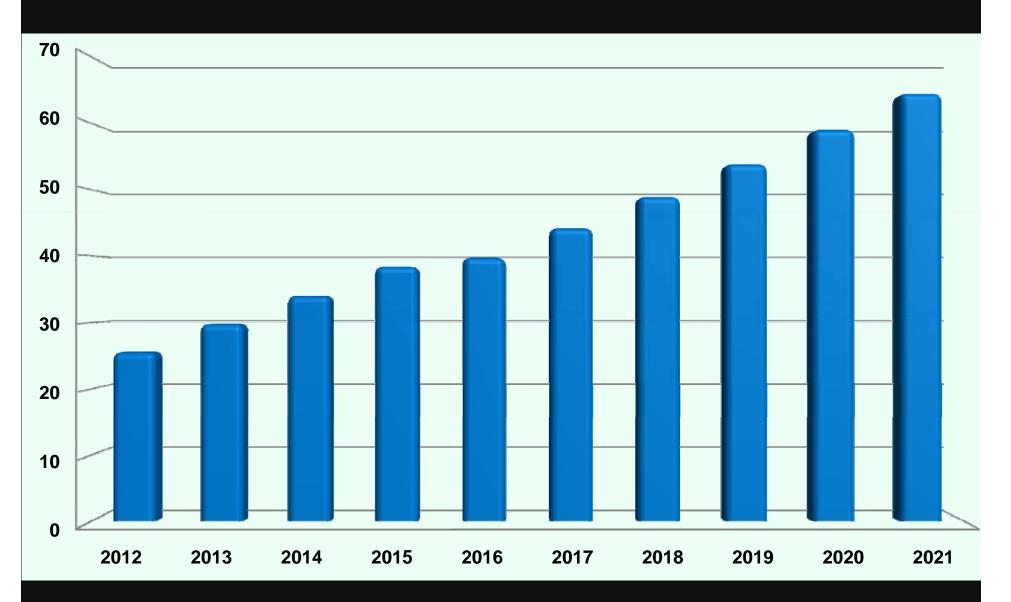




History of Water/ Wastewater Capital Budgets 2001-2011 (in millions of dollars)



Projected Capital Expenditures - W/WW Financial Plan (in millions of dollars)



Roads Experience Sustainability Plan



Current Asset Value

\$ 3 B

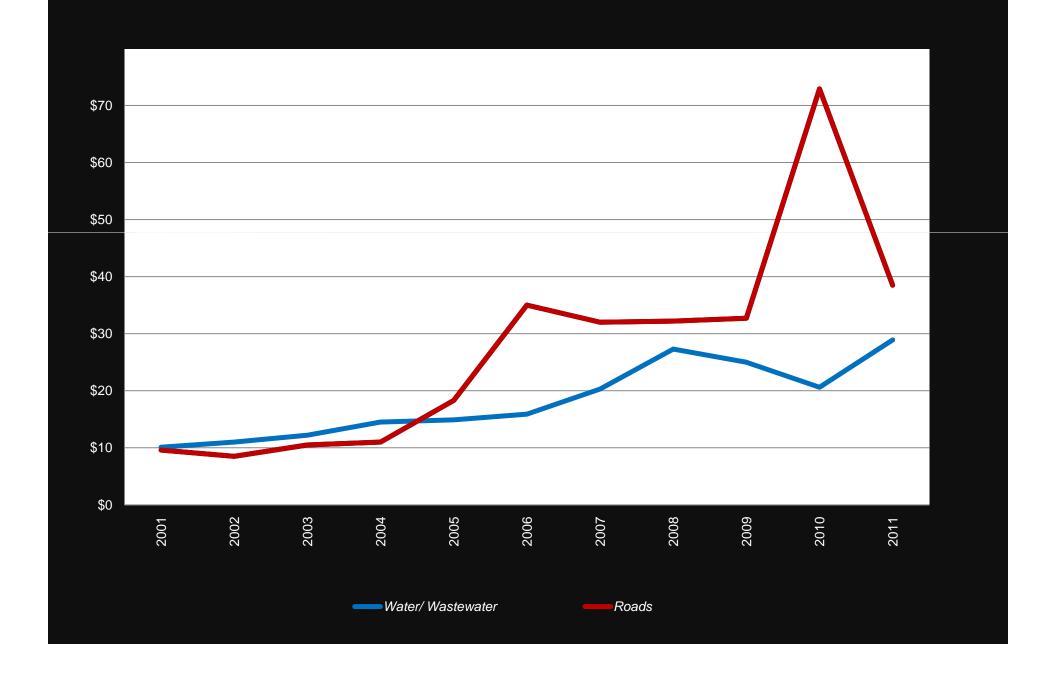
Current Annual Budget

\$32 M





History of Roads & W/WW Capital Budgets 2001-2011 (in millions of dollars)





Projected Capital Projects

	2011	2012	2013	2014	2015
Water	17.3	10.3	10.5	10.7	10.9
Waste Water	11.8	24.2	13.2	12.6	12.8
Roads	38.6	31.0	32.2	32.8	33.8
Total	67.7	65.5	55.9	56.1	57.5



CapitalBudget

Capital Roads Budget Distribution



Project Category	Guideline Percentage
Major Roads and Arterials	30
Minor Roads, Local Streets and Sidewalks	20
New Roads/Road Widenings	20
Bridge Rehabilitation	15
Storm Water Systems	5
Consulting Engineer Services, Design and Supervision	5
Traffic Signals; New Upgrades	1
Miscellaneous (Street Lighting, Crack Sealing, Contingencies, etc.)	4





Roads Overall Condition Index (OCI) Criteria



Overall Condition Index (OCI) Criteria	Points
Condition Rating/Cost Benefit	30
Safety	25
Associated with Water/Wastewater Projects	20
Economic Development Public Input	15
Environment and Traffic Congestion Issues	10



100



2011 Highlighted Capital Roads Projects



Previous Council Approvals	\$4.0 M
----------------------------	---------

Projects

Maley Drive	\$3.6 M
-------------	---------

Levesque Street \$1.35 M

Bancroft Drive \$2.1 M

Sellwood Avenue \$0.2 M

Mountain Street \$0.35 M

MR 8 \$2.9 M

Radar Road \$1.5 M

Regent Street \$1.65 M

Seven Bridges \$5.6 M

Paquette – Whitson Drain \$2.7 M



2011 Highlighted Capital Water Projects



•	Previous Council Approvals	\$ 2.3 M
•	Watermain Replacement/Rehabilitation	\$ 1.0 M
	Projects	
•	Sellwood Avenue (Capreol)	\$ 2.0 M
•	Levesque Street	\$ 1.5 M
•	Bancroft Drive	\$ 1.4 M
•	Notre Dame Avenue Intersection	\$ 0.5 M
•	Valley Wells	\$ 5.0 M
•	Plants – General	\$ 0.4 M





2011 Highlighted Capital Waste Water Projects



•	Previous Coun	cil Approvals		\$ 2.9 M
•	Condition Assessments			\$ 0.8 M
•	Collection System Projects			\$ 1.8 M
•	Plant Projects - North			\$ 0.4 M
		- South		\$ 3.4 M
•	Lift Stations			\$ 1.3 M
•	System Wide U	Jpgrades		\$ 0.7 M





List of Potential Projects for Additional W/WW Capital Enhancement Options



- Lively Water Tank Demolition
- Southview Drive Bouchard to Cranbrook East, Watermain and Sanitary Sewer Upgrades
- Jacob Lift Station Upgrades









Questions?





CapitalBudget